## COMMUNITY BOARD MEMBERS REPORT

Report to Community Board Te Hiku

Members Name John Stewart

**Subdivision** Kaitaia

Date August 22

## REPORT

### 1) Meetings/Functions

16/08 Te Hiku community board footpath meeting and board meeting 22/08 KBA Meeting

23/08 Community board meeting and Te ahu (strategic plan meeting) 27/08 HBGFC wharf opening

#### 2) Issues -

On 23<sup>rd</sup> April 2021 Bill Subritzky and I presented the Te Hiku Community boards submission to the council long term plan. Part of that submission was for the Pukenui boardwalk concept from the commercial wharf to Lambs bridge reserve.

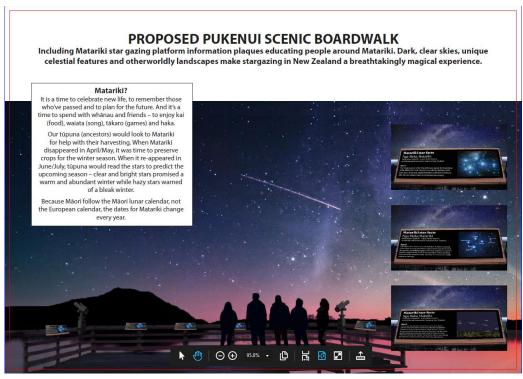
The Te hiku board want to remind council that this concept is there to protect the reserve from further erosion.


As it is a walkway with educational plaques and a matariki viewing platform, some of its funding can come from outside council and ratepayers, we as a board want to get this across the line. The first stage is getting money to plan and cost the walkway, without this we can't go for funding.


You will see in my latest concept I have included the matariki platform as there is added funding for matariki tourism projects. I have also added a new image of a cheaper gabion basket option for the foundations and maybe just a gravel footpath.

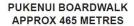
This will be a great test to see if the community want tp then proceed with more protection paths but from south of the commercial wharf back to the game club

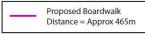
# PROPOSED WALKWAY WITH UPDATED MATARIKI PLATFORM AND SAMPLE OF GABION BASKET PATHWAY

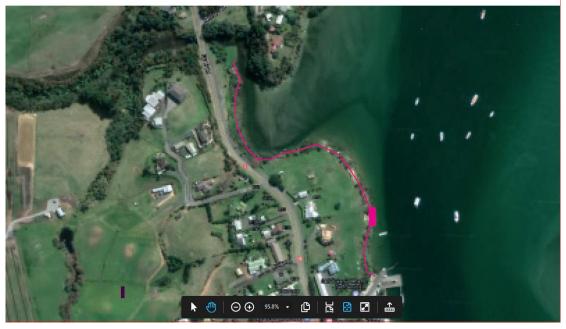












On a similar subject that involves the same reserve.

The Te hiku Board as a team decided to remove the following plans (2screen shot images below) from any community consultation, as why would we build a walkway on top of a reserve that is not stable when we plan to build a walkway around the reserve above high water mark into the cliff to make it stable?.

Why then did council (3months later) send landowners a letter to make it known there will be surveyors turning up to look into the exact work the community board removed from our plans.?



Lambs reserve southern end with boardwalk ramp to Pukenui wharf

Trail marker

Bollard

Baardwalk Ramp from cliff top to Pukenui Wharf road, approximately 50 m but built to suit a 1:12 slope. Boardwalk to follow slope line and end to the west of the Petrol pump.

Indicative Boardwalk layout, an alternative would be a switch back design.